



Transferring Aqua MODIS RSB Radiometric Calibration to SNPP VIIRS

Aisheng Wu^a, Jack Xiong^b, Changyong Cao^c and Vincent Chiang^a

^a Science and Systems Inc, Lanham, MD 20706
 ^b Science and Exploration Directorate, NASA/GSFC, Greenbelt, MD 20771
 ^cNOAA/NESDIS/STAR, College Park, MD 20740





- Introduction
- Methodology
 - 1) SNO (simultaneous nadir overpasses), 2) Libya-4 desert, and 3) Dome C sites
- Results
 - **BRDF** correction
 - Comparison of refl trends from the three approaches
 - MODTRAN simulated at-sensor refl ratios (VIIRS/MODIS)
 - Calibration differences between VIIRS & MODIS
- Summary





- Important to track VIIRS RSB calibration stability and performance
- NASA LandPeated provided reflectance time series over the first 3 years
- Comparison with a stable and well-calibrated MODIS sensor provides a quick and proper assessment
- The widely used pseudo-invariant sites (Libya-4 desert, Dome C snow) provide excellent opportunity to examine radiometric stability

Visible Infrared Imaging Radiometer Suite



VIIRS RSB			MODIS RSB		
Band	CW	BW	Band	CW	BW
	(nm)			(nm)	
M1	412	20	B8	412	15
M2	445	18	B9	443	10
M3	488	20	B10	488	10
M4	555	20	B4	555	20
M5	672	20	B1	645	50
M6	746	15	B15	748	10
M7	865	39	B2	858	35
M8	1240	20	B5	1240	20
M9	1378	15	B26	1375	30
M10	1610	60	B6	1640	24
M11	2250	50	B7	2130	50
11	640	80	B1	645	50
12	865	39	B2	858	35
13	1610	60	B6	1640	24

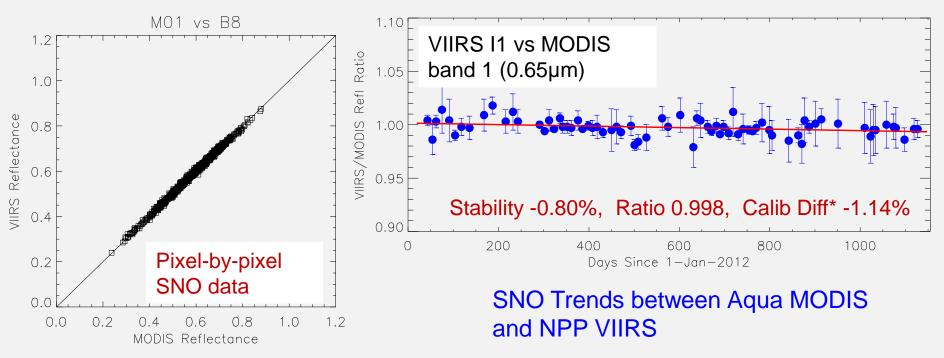
Suomi NPP VIIRS

- Scanning radiometer
- 22 bands between 0.4 and 12 µm
- Afternoon polar orbit
- Swath distance of 3000 km
- Nadir resolutions: 0.37, 0.74 km
- Launched Oct 28, 2011
- Aggregation, dual-gain, xtalk
 <u>Terra/Aqua MODIS</u>
- Scanning radiometer
- 36 bands between 0.4 and 14 μm
- Morning/afternoon polar orbits
- Swath distance of 2330 km
- Nadir resolutions: 0.25, 0.5, 1.0 km
- Launched Dec 1999 & May 2002



SNO (Simultaneous Nadir Overpasses)






- Reflectance ratio approach between two sensors (VIIRS & MODIS)
- Significantly reduce impacts of viewing and illumination angle differences and changing surface (< 30s)
- Always at different locations



Libya 4 desert site





A semi-empirical bi-directional reflectance function (BRDF) consisting of two kernel-driven components (f_1 and f_2)

BRDF $(\theta, \psi, \varphi) = K_0 + K_1 f_1(\theta, \psi, \varphi) + K_2 f_2(\theta, \psi, \varphi)$

 θ , ψ , φ - solar zenith, view zenith and relative azimuth angle

 K_0 , K_1 and K_2 – site-dependent coefficients

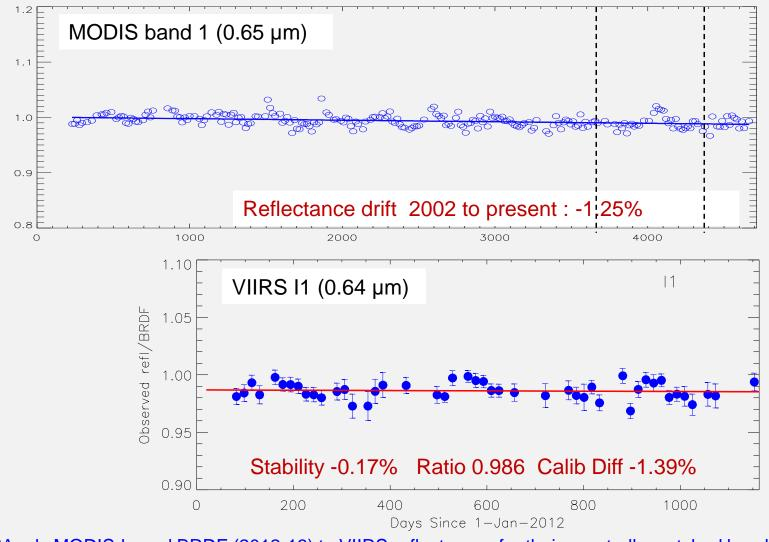
Libya 4 Desert (2007/275) (28.55°N, 23.39°E)

20 x 20 km

- Excellent radiometric stability
- Repeatable orbits (every 16 days) maintain constant viewing angles to each site
- need surface measurements and atmospheric correction to conduct absolute calibration





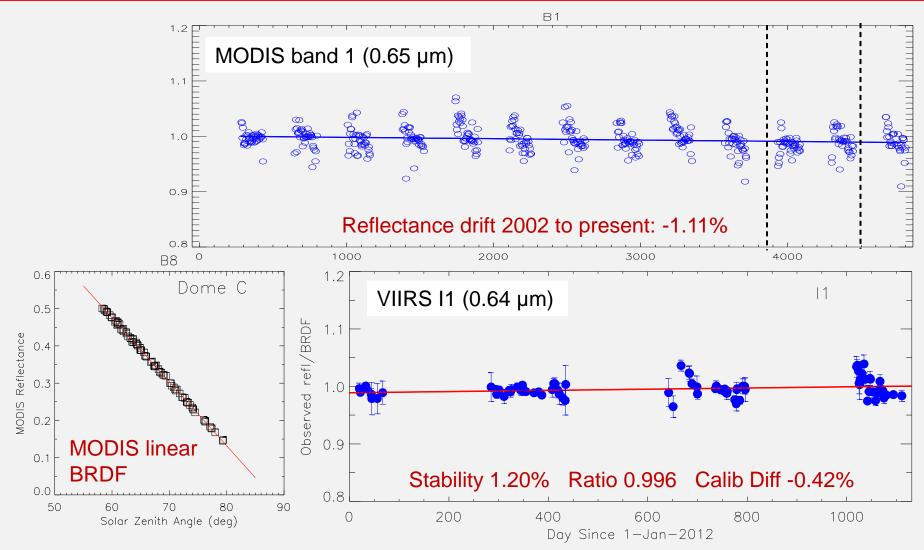


*Apply MODIS-based BRDF (2012-13) to VIIRS reflectances for their spectrally matched bands. For Libya-4 site, local crossing time difference is 15 minute between the two sensors.



Reflectance trend over Dome C site



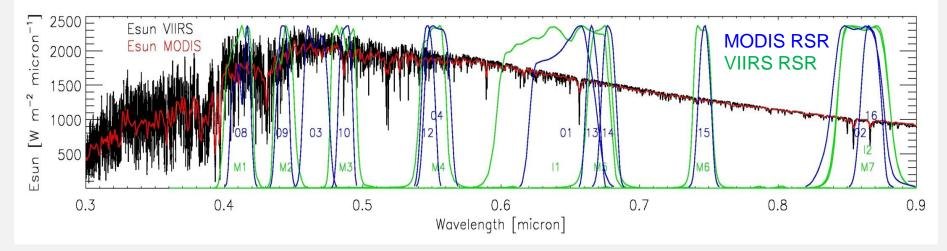


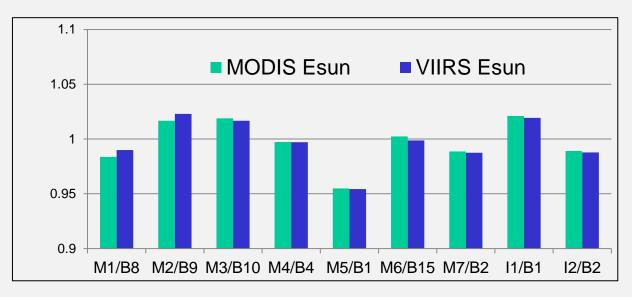
Apply MODIS-based Dome C linear BRDF (2012-13) to VIIRS reflectances



Solar Irradiance Models and RSR



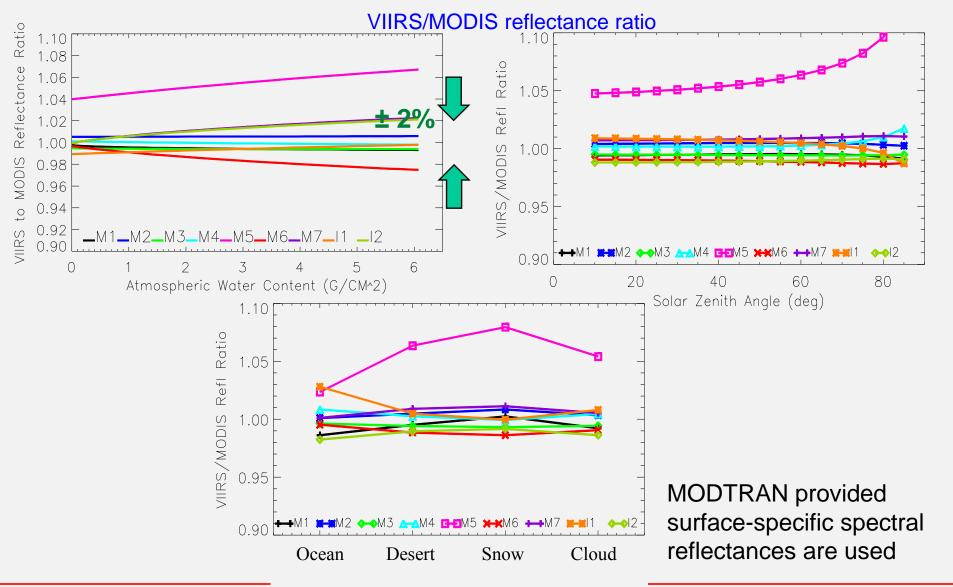




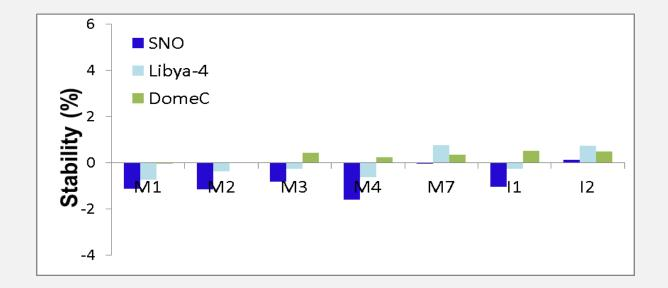
VIIRS to MODIS radiance ratios determined using sensor-based Esun models (MODIS and VIIRS) and RSR for their spectrally matched bands

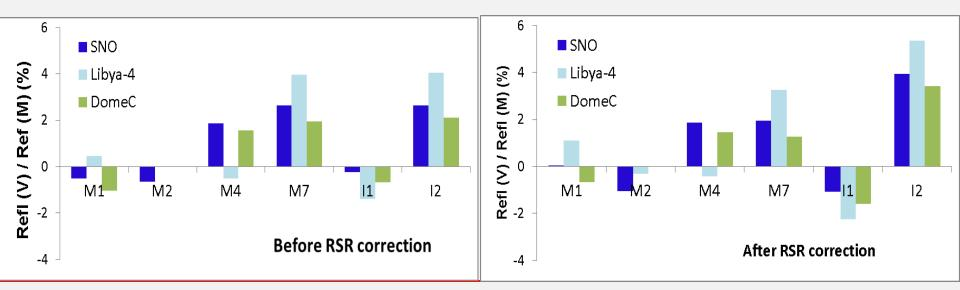






VIIRS and MODIS calibration consistency









- Three vicarious approaches are used to evaluate the newly launched Suomi NPP VIIRS RSB SDR stability and performance: 1) well-calibrated Aqua MODIS, 2) Libya 4 desert site, 3) Dome C snow site
- NASA LandPeate VIIRS SDR RSB show a generally stable trend within 1% over the first three-year mission.
- With the help of MODTRAN simulated at-sensor radiances, the results of this study show that the relative calibration differences between the two sensors are within 2% for most RSB and 3% for I2.
- Comparison with results from three approaches shows that the trends have an agreement of within 2%.